Research Paper



Human-environment interaction during the Holocene along the shoreline of the Ancient Lake Ladoga: A case study based on palaeoecological and archaeological material from the Karelian Isthmus, Russia The Holocene 2020, Vol. 30(11) 1622–1636 © The Author(s) 2020 © 0

Article reuse guidelines: sagepub.com/journals-permissions DOI: 10.1177/0959683620941071 journals.sagepub.com/home/hol

Alenius T,^{1,2} Gerasimov D,³ Sapelko T,⁴ Ludikova A,⁴ Kuznetsov D,⁴ Golyeva A⁵ and Nordqvist K⁶

Abstract

This paper presents the results of pollen, diatom, charcoal, and sediment analyses from Lake Bol'shoye Zavetnoye, situated between the Gulf of Finland and Lake Ladoga on the Karelian Isthmus, north-western Russia. The main goal is to contribute to the discussion of Neolithic land use in north-eastern Europe. The article aims to answer questions related to Stone Age hunter-gatherer economy, ecology, and anthropogenic environmental impact through a comprehensive combination of multiple types of palaeoecological data and archaeological material.

According to diatom data, Lake Bol'shoye Zavetnoye was influenced by the water level oscillations of Ancient Lake Ladoga during much of the Holocene. Intensified human activity and prolonged human occupation become visible in the Lake Bol'shoye Zavetnoye pollen data between 4480 BC and 3250 BC. During the final centuries of the Stone Age, a new phase of land use began, as several anthropogenic indicators, such as *Triticum, Cannabis*, and *Plantago lanceolata* appear in the pollen data and a decrease in *Pinus* values is recorded. In general, the results indicate that socio-cultural transformations could have taken place already from the mid-5th millennium BC onwards, including new ways of utilizing the environment, perhaps also in the field of subsistence, even though the livelihood was based on foraging throughout the period.

Keywords

Holocene, human-environment interactions, hunter-gatherer archaeology, the Karelian Isthmus, lake sediment, palaeoecology

Received 12 January 2020; revised manuscript accepted 15 June 2020

Introduction

Due to global climate change, human impact on the environment has become a burning topic for the Anthropocene of the early 21st century. However, human-environment relationships can be traced to the early history of mankind. In discussing prehistoric societies, changes taking place in human communities are often seen as a direct response to climatic and environmental change. Even though, in many cases, nature placed clear boundaries on human action, there is no reason to neglect social and cultural drivers – prehistoric humans had an impact on the environment, too.

In the context of traditional or prehistoric societies, productive livelihoods (cultivation and animal husbandry), often appearing together with large and sedentary settlements, have been linked with the first occurrences of substantial anthropogenic environmental impact (e.g. Boivin et al., 2016; Kennett et al., 2006; Snitker, 2018). Hunter-gatherers, living more "in tune with nature", would have had a smaller effect that may not necessarily even be visible in the palaeoecological records. Even though some ethnographic examples show that the latter also affect their environment (e.g. Adaev, 2017; Sauer, 1971), views on the topic have remained static and research limited.

In the traditional western European view, the productive livelihoods are connected with the concept of the Neolithic, but this cannot be held as a universal axiom. In eastern Europe and the Eurasian boreal zone, the appearance of pottery production has been considered as the main criterion of the period: despite continuing to rely on hunting, fishing, and gathering for subsistence, human groups adopted many other novelties and underwent major changes, which resulted in advanced and complex societies (Gurina, 1973; Oshibkina, 2006). This is in accordance with the recently advocated diverse view on the Neolithic (see Barker, 2006; Nordqvist, 2018; Thomas, 2016), which tries to avoid the simplistic juxtaposition between cultivators and hunter-gatherers.

¹Turku Institute for Advanced Studies, TIAS (Department of Archaeology), University of Turku, Turku, Finland ²Department of Cultures, University of Helsinki, Helsinki, Finland

⁵Institute of Geography, Russian Academy of Sciences, Moscow, Russia ⁶Faculty of Arts, University of Helsinki, Helsinki, Finland

Corresponding author:

Alenius T, Turku Institute for Advanced Studies, TIAS (Department of Archaeology), FI-20014 University of Turku, Finland. Email: teija.alenius@utu.fi

³Museum of Anthropology and Ethnography/Kunstkamera, Russian Academy of Sciences, St Petersburg, Russia

⁴Institute of Limnology, Russian Academy of Sciences, St Petersburg, Russia

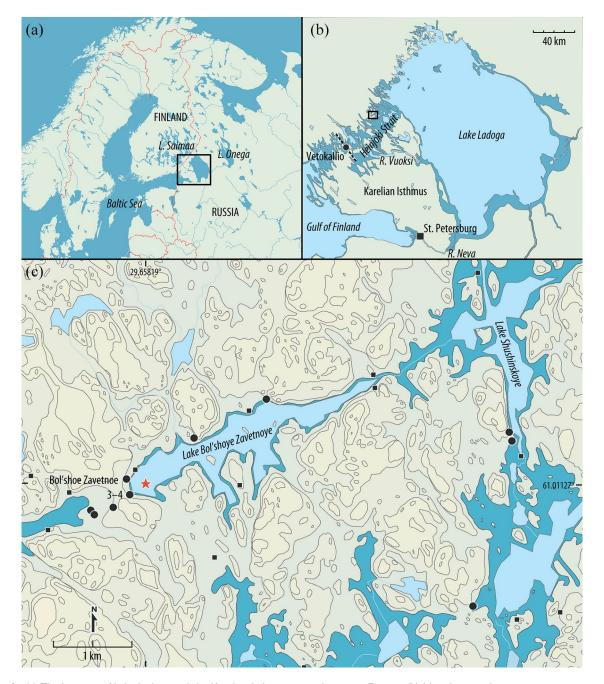


Figure 1. (a) The location of Lake Ladoga and the Karelian Isthmus in north-eastern Europe. (b) Map showing the maximum area covered by Ancient Lake Ladoga before the formation of the Neva outlet. The Vetokallio threshold separated the waters of the Baltic and Ladoga Basins, connected through the Ancient Heinjoki Strait until the birth of the River Neva. The location of Lake Bol'shoye Zavetnoye is marked with a rectangle (redrawn from Saarnisto and Grönlund, 1996). (c) Lake Bol'shoye Zavetnoye and its surroundings. The present water level (17.2 m in BZL) is shown in light blue. Darker blue represents the 20-m level and approximates the hydrological situation during much of the Neolithic. Black dots indicate the locations of Stone Age–Early Metal Period sites and black squares indicate the stray find locations in the area. The sediment coring site is marked with a red star. Contours at 10-m intervals.

North-eastern Europe provides a good setting for exploring hunter-gatherer encounters with the physical environment during the period labeled here as the Neolithic, that is, ca. 5500–1800 BC. The present study is based on materials from the area of the Karelian Isthmus, situated between the Gulf of Finland and Lake Ladoga in north-western Russia (Figure 1). Over a century of archaeological research has revealed more than 300 Stone Age and Early Metal Period sites, which provide evidence of intensive hunter-gatherer presence in the area during the Holocene (Gerasimov et al., 2003; Kulkova et al., 2015; Nordqvist et al., 2009; Seitsonen et al., 2017).

The Karelian Isthmus has been a sensitive environment whose natural setting was heavily shaped by the oscillations of water levels in Lake Ladoga and the Baltic Basin. These changes were the result of post-glacial isostatic land uplift, which still continues, as well as changes in global ocean levels (see Gerasimov and Subetto, 2009; Saarnisto and Grönlund, 1996). Evidence of these oscillations is well preserved in lake and bog sediments, as well as in stratified multilayer archaeological sites. The dynamic environment also posed challenges for the prehistoric populations, which were often dependent on the exploitation of aquatic resources (Seitsonen et al., 2017): settlement sites are customarily located on the shores of Ancient Lake Ladoga or along the labyrinthine water route connecting the lake and the present-day Gulf of Finland (Figure 1a, b).

Lake sediments accumulated in small lakes are suitable for pollen-based land use reconstructions of prehistoric populations (Bennett and Willis, 2001). There is a number of small basins suitable for such studies in the central and northern parts of the Karelian Isthmus. However, many of them were isolated from Lake Ladoga only after the formation of the River Neva that took place between 1460 and 1300 BC (see below) and allow following land use and human activities only after this time, that is, from the Bronze Age onwards. While several investigations concentrated on studying anthropogenic impact in the Bronze and Iron Ages (and later) have been conducted on the Karelian Isthmus (e.g. Alenius et al., 2004; Miettinen et al., 2005; Taavitsainen et al., 1994; Saarnisto and Grönlund, 1996; Vuorela et al., 2001), high-resolution pollen analyses focusing on human-environment interaction and anthropogenic impact on vegetation during the earlier periods (Mesolithic-Neolithic) are scarce so far (see Dolukhanov et al., 2010; Kulkova et al., 2014).

In order to capture the earliest and often very slight anthropogenic signals and to understand human-environment interaction on the Karelian Isthmus, it is necessary to produce accurate, highresolution proxy data from lake sediments that also cover the Stone Age. Lake Bol'shoye Zavetnoye (also Fi. Juoksemajärvi), situated on the northern Karelian Isthmus, was also influenced by the water level oscillations of Ancient Lake Ladoga during much of the Holocene. This paper presents the results of pollen, diatom, charcoal, and sediment analyses from this lake basin and traces its environmental history. Lake Bol'shoye Zavetnoye was chosen as a study site because (1) the lake was a small and sheltered bay during much of the Mesolithic and the Neolithic and therefore suitable for studying land use history, and (2) the basin is located optimally with respect to archaeological sites and research input. Intensive archaeological studies on the shores of the lake have revealed traces of human activity from the Late Mesolithic to the Late Neolithic (Halinen et al., 2008; Nordqvist and Lavento, 2008). The main goal of this paper is to contribute to the discussion of Neolithic land use in north-eastern Europe. The article aims to answer questions related to Stone Age hunter-gatherer economy, ecology, and anthropogenic environmental impact through a comprehensive combination of multiple types of palaeoecological data and archaeological material.

The following archaeological periodization is used in this paper: Mesolithic 8700–5300 BC; Early Neolithic 5300–3900 BC; Middle Neolithic 3900–2800 BC; Late Neolithic 2800–1800 BC; Early Metal Period/Bronze Age 1800 BC onwards.

Study area and site description

Environmental setting

Lake Bol'shoye Zavetnoye (hence BZL; $61.01127^{\circ}N$, 29.65819°E) is located on the Karelian Isthmus between the Gulf of Finland and Lake Ladoga, approximately 130 km north of St Petersburg (Figure 1). The lake is about 1.2 km^2 in size, and the maximum depth is 8 m with an average depth of 4 m. The current vegetation is dominated by coniferous and mixed forests, and the undergrowth consists of crowberry, lingonberry, and bilberry (Halinen et al., 2008). The mean annual temperature in the area is $+3 \,^{\circ}C$, with the coldest temperatures in January ($-9 \,^{\circ}C$) and the warmest in July ($+16 \,^{\circ}C$). The mean annual precipitation today is 600 mm year⁻¹ (Subetto et al., 2002b).

The research area belongs to the Vuoksi-Maritime (Vuoksa-Primorskaya) geomorphological province of the Karelian Isthmus, which is characterized by the predominance of morainic and fluvioglacial deposits (partly shaped by the Holocene water oscillations) and bedrock outcrops (Archaean and Proterozoic gneiss, granite, schist, diabase, and other crystalline rocks) (Saarnisto, 2003). In the BZL area, the landscape is dominated by fluvioglacial delta sediments and eskers located between rocky ridges. The terrain has a relatively steep profile, especially around the lake basin, with a relief amplitude between ca. 20 and 55 m (all elevations in the article are absolute meters above sea level in the Baltic system). Thus, the utilizable area is fairly narrow and human habitation in historical times has been restricted to individual houses and small field plots along the lake shores.

BZL (17.2 m asl) belongs to the Vuoksi drainage area, which flows into the Ladoga Basin. Today, it occupies a valley running roughly SW-NE and is about 3.4 km long and ca. 114 ha in size (Figure 1c). At the Late Pleistocene-Holocene transition, the Baltic Ice Lake (BIL) level sank rapidly by tens of meters to the level of the ocean in ca. 9500 BC, which led to the emergence of large land areas in NW Russia, including BZL (Saarnisto and Grönlund, 1996; Subetto et al., 2002a). After 9000 BC, the water level rose again, and the Ancylus transgression maximum, ca. 8500-8200 BC, is visible as the highest shore terrace (ca. 24 m) around BZL. Consequent regression then stabilized the water level at about 20-21 m during the Mesolithic around 7800 BC (Gerasimov and Kul'kova, 2003; Saarnisto, 2008). BZL was a long bay connected with the inner archipelago of Ancient Lake Ladoga and located at the northern end of the former Heinjoki Strait that joined Lake Ladoga and the Baltic Basin (Figure 1b).

The transgression of the Litorina Sea in the Baltic culminated between 5500 and 5300 BC. The Baltic coast on the Karelian Isthmus was affected by the sea level rise, while other areas might have been affected by the indirect influence of transgression (Gerasimov and Subetto, 2009; Miettinen, 2004; Miettinen et al., 2007; Saarnisto and Grönlund, 1996). In BZL, lithological and geochemical analyses have suggested an impact on the second terrace (23 m), possibly formed during the transgression (Gerasimov and Kul'kova, 2003; Gerasimov and Subetto, 2009). Similarly, the outburst of Ancient Lake Saimaa into Lake Ladoga through the newly-created River Vuoksi immediately after 4000 BC caused the water levels to rise 1-2m in many parts of the Karelian Isthmus (Gerasimov and Subetto, 2009; Saarnisto and Grönlund, 1996; Saarnisto, 2003; Sevast'yanov et al., 2001). No clear traces of this event are, however, visible in the bottom sediments or in the stratigraphy of archaeologically investigated areas (Gerasimov and Kul'kova, 2003; Halinen et al., 2008). All in all, a major change in the water level took place only when the transgressing Lake Ladoga broke a new outlet through the River Neva between 1460 and 1300 BC (Dolukhanov et al., 2009; Saarnisto and Grönlund, 1996; Taavitsainen et al., 1994): the water level sank by ca. 3 m to its present level and the lake was finally isolated.

Archaeological context

Archaeological research in the BZL basin started in 1911, when some stray find locations were inspected in the area (Halinen et al., 2008). Studies were continued only in the late 1990s and early 2000s, when altogether seven Stone Age–Early Metal Period sites were documented on the northern and western shores of the lake (Lavento et al., 2001; Nordqvist and Lavento, 2008) and excavations were conducted at the site of Bol'shoe Zavetnoe 4 (Juoksemajärvi Westend) (Halinen et al., 2008; Timofeyev et al., 2003). In addition, several stray finds from the area are known (Figure 1c).

Most of the sites found in the surveys have produced just a few finds, and their character – and in many cases also their more accurate dating – remains unknown. However, at the western end of the lake there is a find zone that is approximately 300 m long (the sites of Bol'shoe Zavetnoe 3–4, that is, Juoksemajärvi West and Westend) and consists of numerous activity areas. It includes 10 housepits (remains of Stone Age pithouses) located in three concentrations – one at the ca. 24-m terrace, two others at the ca. 20–21-m terrace. The modern sand pit at the site may have destroyed some additional housepits. Only one housepit and a few test pits have been excavated in this vast area, but finds and observations provide evidence of multiple use phases of different ages.

The oldest human habitation on the Karelian Isthmus dates to the early 9th millennium BC (Gerasimov and Kriiska, 2018; Jussila et al., 2012). Even though the environment would have permitted settlement in the BZL area already in the Ancylus period, human presence here can be dated at the earliest to the Late Mesolithic, the 7th millennium BC, through some diagnostic finds and one radiocarbon dating (see Supplement 1 for radiocarbon datings obtained from the site of Bol'shoe Zavetnoe 4). The beginning of the Early Neolithic is connected with the appearance of Sperrings (or Early Comb) Ware, dated between 5300 and 4400 BC (older phase) and 4500-4000(3800) BC (younger phase) (Mökkönen and Nordqvist, 2019; Nordqvist, 2018). Sperrings Ware has been excavated from the western end of the lake. A few sherds of pottery resembling Pit Comb Ware have been discovered as stray finds, and they may also date to the second half of the 5th millennium BC (Nordqvist, 2018; Tarasov et al., 2017).

The next phase, Typical Comb Ware, is represented by materials from several locations around the lake, most of which are practically stray finds. Generally, Typical Comb Ware is dated to 3900–3400 BC (Nordqvist, 2018; Pesonen, 2004). The so-called Late Comb Ware, which is partly contemporaneous with it and partly later, is represented in the area by a few sherds. Starting from the mid-4th millennium BC, asbestos- and organic-tempered potteries also enter the stage (Nordqvist, 2018; Tarasov et al., 2017). No pottery unquestionably belonging to this phase is known in the BZL area. However, based on certain structural properties, diagnostic stone artifacts, and radiocarbon datings, the use of the excavated housepit on the 24-m terrace has been connected with this time (Halinen et al., 2008; Seitsonen et al., 2012), although the other groups of dwellings may be connected with Typical Comb Ware as well.

Corded Ware characterizes the 3rd millennium BC in many areas, but it is not present in the BZL materials. No finds dating to the turn of the Stone and Bronze Ages, the later 3rd or early 2nd millennia BC, are known either, except for one (otherwise undetermined) pottery piece with textile impressions found at the eastern end of the lake. However, based on some ¹⁴C datings, the final use phase of the excavated area at the Bol'shoe Zavetnoe 4 site has been placed in this period (Seitsonen et al., 2012).

The wide extent, thick and/or stratified cultural layers, and other settlement structures (pithouses and fireplaces) indicate that the western end of the lake has been used recurrently and that at least during certain periods the area has served as a more sedentary basecamp-like location, where at least part of the population stayed for extended periods of time (Nordqvist and Lavento, 2008). On the other hand, many of the smaller sites may represent short-term camp sites or task areas, although the uneven focus of archaeological research can introduce some bias into the general settlement picture. In any case, the BZL shores were utilized quite intensively and continuously for several thousands of years between the 7^{th} and 3^{rd} millennia BC, probably also later. The intensity of occupation varied at different times: some phases are represented by clear archaeological material, but some are only hinted at by radiocarbon datings whose connections to cultural or natural processes are not always clear.

Osteological material (burned bones) from excavations at the site of Bol'shoe Zavetnoe 4 indicates the importance of aquatic resources (fishing), supplemented by the hunting of terrestrial mammals, sealing, and fowling (Halinen et al., 2008). This data is in accordance with the observations made about the Stone Age and Early Metal Period hunter-gatherers at Lake Ladoga in general (Seitsonen et al., 2017). The earliest evidence (bones) of animal husbandry dates to the 1st millennium BC in the vicinity of Lake Ladoga (Yushkova, 2011) and even later on the Karelian Isthmus (Uino, 1997); this is considerably later than in the surrounding areas of Finland and Estonia (3rd millennium BC

onwards; Lõugas et al., 2007; Bläuer and Kantanen, 2013), and may reflect a research bias.

Material and methods

Coring, sediment stratigraphy, and dating

Sediment cores were taken from a bay at the south-western end of BZL, next to the vast Stone Age site of Bol'shoe Zavetnoe 3-4, at a spot where the water depth was 3.80 m (Figure 1c). The bay itself is about 27 ha in size, and in terms of pollen source area, it can be considered as a medium-sized lake. According to simulations, the relevant source area for medium-sized lakes is ca. 600-800 m from the lakeshore, with about 30-45% of the total pollen load coming from within this distance (Sugita, 1994). A set of partly overlapping sediment sequences consisted of five cores as follows (measured from the water surface): core 1 (3.8-4.8 m), core 2 (4.7-5.7 m), core 3 (5.6-6.6 m), core 4 (6.5-7.5 m), and core 5 (8.35-7.35 m) (Figure 2). LOI was determined at a 1-cm resolution by burning previously dried (105 °C, overnight) sediment samples in a furnace for 6h at 550 °C. The sediment sequence was dated by means of nine accelerator mass spectrometry (AMS) dates obtained from 1-cm-thick bulk sediment samples in the Poznań Radiocarbon Laboratory (Table 1). All of the dates were calibrated using OxCal 4.3 [118] (Bronk-Ramsey, 2009), which employs the IntCal13 atmospheric curve (Reimer et al., 2013). The age-depth model was likewise created with OxCal 4.3 using the deposition model P Sequence (Bronk-Ramsey, 2008).

Pollen and charcoal analyses

Subsamples for pollen analysis were prepared according to the procedure suggested by Bennett and Willis (2001). For calculations of pollen and charcoal (≥10µm in size) concentrations (number of pollen grains or charcoal particles per cubic centimeter of sediment), two Lycopodium tablets (Stockmarr, 1971) were added to samples of 1 cm³ in volume before preparation. A minimum number of 600 pollen grains were counted. In order to obtain a high temporal resolution for the Neolithic period, sediment cores were analyzed at a high-resolution (in each cm) from the surface until 550 cm, that is, until 5656 BC. The lower parts of the sediment (550-800 cm) were analyzed using a resolution of 10 cm. Due to the low pollen concentration in the clayish lowermost part of the sediment (740-800 cm), only ca. 100 pollen grains were counted. The identification of pollen species was based on the publications of Erdtman et al. (1961), Fagri and Iversen (1989), Moore et al. (1991), Reille (1992, 1995), and Beug (2004).

Calculations for pollen percentages were based on the basic sum of terrestrial pollen grains, P, that includes arboreal pollen [AP = including Picea (spruce), Pinus (pine), Betula (birch), and Alnus (Alder)], nonarboreal pollen (NAP), and noble deciduous trees [=QM including Corylus (hazel), Ulmus (elm), Quercus (oak), Tilia (lime), Carpinus (hornbeam), Fraxinus (ash), and Fagus (beech)]. The aquatic pollen and spores were calculated from the sums P + AqP and P + Spores. Biostratigraphical data treatment and diagrams were handled with Grimm's (1991) TILIA and TILIA GRAPH programs. Stratigraphically constrained cluster analysis (CONISS) was used to assist zonation (Grimm, 1987, 1991). In the zonation, count data were used and aquatics and spores were removed from the analysis.

Diatoms and other microbiomorphical analyses

The diatoms, chrysophyte cysts, and sponge spicule phytoliths were analyzed from 1-cm-thick sediment samples collected at

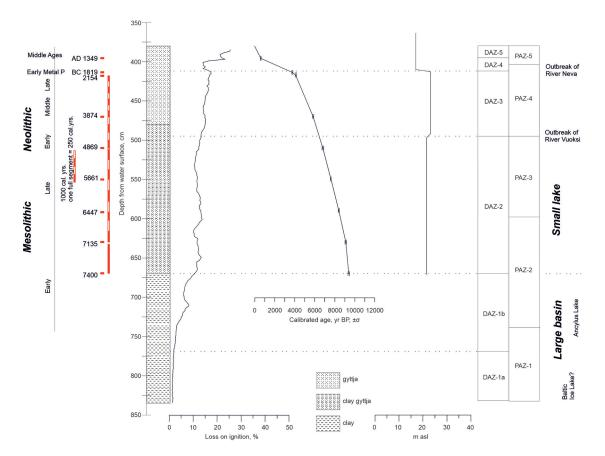


Figure 2. Sediment stratigraphy, loss-on-ignition, shore displacement curve (showing water level fluctuations during the "small-lake" phase) and the age-depth model based on nine calibrated radiocarbon dates (obtained from bulk sediment, see Table I) of the Lake Bol'shoye Zavetnoye sediment sequence.

Table 1. Radiocarbon dates obtained from the Lake Juoksemajärvi sediment sequence.

Laboratory no.	Sample depth (cm) from water surface	¹⁴ C age year BP	68.2 % cal age ranges (from) (to)	95.4 % cal age ranges (from) (to)
Poz-83563	396	610±30	1302AD (27.5%) 1329AD 1341AD (27.0%) 1367AD	1295AD (95.4%) 1404AD
Poz-83565	414	3495±30	1880BC (12.5%) 1861BC 1853BC (55.7%) 1771BC	1900BC (94.0%) 1741BC
Poz-83564	417	3745±35	2203BC (50.7%) 2131BC 2085BC (17.5%) 2051BC	2214BC (86.2%) 2035BC
Poz-77604	470	5110±40	3966BC (24.1%) 3936BC 3872BC (44.1%) 3811BC	3981BC (95.4%) 3797BC
Poz-77603	510	5970±60	4937BC (68.2%) 4788BC	4999BC (95.4%) 4719BC
Poz-77602	550	6750±50	5706BC (18.3%) 5683BC 5678BC (49.9%) 5628BC	5732BC (90.1%) 5611BC
Poz-77601	590	7590±50	6477BC (68.2%) 6413BC	6533BC (92.4%) 6374BC
Poz-77600	630	8140±50	7179BC (68.2%) 7062BC	7306BC (95.4%) 7048BC
Poz-77598	z-77598 670 8380±50		7526BC (48.0%) 7449BC 7551BC (95.4%) 7330B0 7409BC (20.2%) 7366BC	

intervals of 5–10 cm for most of the sequence, except the uppermost 0.3 m, where the samples were taken at a resolution of 1–2 cm. The samples were dried and weighed for further calculation of the diatom concentration. The laboratory treatment and diatom slide preparation followed the standard procedure with the oxidizing of the organic matter in H_2O_2 , followed by fractionizing in heavy liquid (Cd2J+KJ, specific density 2.6 g·cm⁻³) for mineral sediments and subsequent washing in distilled water (Davydova, 1985). The residual material was diluted with a measured amount of water and stirred carefully. A drop of 0.1 ml of the suspension was used for slide preparation. Diatom identification follows Krammer and Lange-Bertalot (1986–1991). Additional publications were used for the identification of *Aulacoseira* taxa (Camburn and Kingston, 1986; Haworth, 1988; Siver and Kling, 1997). Other aquatic siliceous microfossils, chrysophyte cysts (Chrysophycea, golden algae), and sponge spicules (structural elements of aquatic invertebrates, Porifera), were counted alongside with diatoms. The absolute abundances (concentrations in g⁻¹ of dry sediment) of each group of microfossils were subsequently calculated following the method outlined by Davydova (1985).The diatom assemblage subdivision into "large-lake species" and "small-lake species"

was based on Risberg et al. (1996) and Hedenström and Risberg (1999) with amendments from Jouse (1961) and Ludikova (2015). The diatom diagram was drawn using the palaeoecological software C2 Version 1.5 (Juggins, 2007).

Results

Lithostratigraphy and physical parameters

The studied sediments consist of gray thin-layer clay smoothly turning into brown clay gyttja and overlaying gyttja in the upper part. The content of organic matter in the core gradually increases from 1 to 25%. Smooth changes in the content of organic matter indicate the absence of interruptions in sedimentation throughout the Holocene history, with the exception of the Late Holocene (Figure 2).

Based on the amount of organic matter content in the core, several periods of sedimentation are distinguished. Deposits from 835 up to a depth of 765 cm are composed of minerogenic fine sediments with consistently low LOI values (up to 2%). Above this (765–734 cm), a gradual but steady increase in the content of organic matter was observed. From 734 cm onwards, the content of organic matter in sediments increases more rapidly, and, having exceeded 10% no later than 7550 BC, remains in the range of 10-17% up to 1700-1900 BC (413 cm). There are several periods of decline in the LOI values: at depths of 710-680 cm (up to 7550 BC), 625-615 cm (7050-6800 BC), and 540-525 cm (5550-5050 BC). At depths of 413-400 cm, there was a sharp decrease in the LOI values; after which a sharp increase in the maximum values in the upper samples was observed. Against this background, at depths of 397-390 cm, there is a decline in the LOI values.

Chronology

The age-depth model, which is based on nine AMS dates of the core sample (Table 2), is presented in Figure 2. The age-depth model suggests a continuous sedimentary archive since about 7540 BC (670 cm; Poz–77598) and 1811 BC (414 cm: Poz-83565) with an average deposition rate of $0.22 \text{ mm year}^{-1}$. In the uppermost part of the sediment, between 414 and 396 cm, there is a very considerable drop in sedimentation rates, and most probably a hiatus.

Diatom, pollen, and charcoal records and other microbiomorphical analyses

Four local diatom assemblage zones (DAZ) were recognized based on the changes in diatom species composition and diatom valve concentration (Figure 3). The pollen record was divided into five local pollen assemblage subzones (PAZ) according to CONISS (Figure 4). The descriptions of the local diatom and pollen assemblage zones, as well as charcoal data, with the accompanying interpretations are presented in Table 2. The results for the phytoliths turned out to be uninformative and were therefore not included in the discussion (see Supplement 2). Concentrations for cysts and sponges are shown in Figure 3.

Discussion

Early stages of the palaeobasin; Baltic Ice Lake and Ancylus Lake

According to the radiocarbon dates (>6350 BC), the initial period of development of the lake corresponds to Early Holocene and probably Late Glacial times, when the large freshwater basins of the BIL and Ancylus Lake subsequently occupied vast areas in the northern part of the Karelian Isthmus. The overall predominance of "large-lake species" in the diatom assemblages

in DAZ-1 suggests their accumulation in a large and deep oligotrophic lake, which is supported by low LOI values. Low diatom concentrations obviously refer to low productivity and high sedimentation rate. The presence of reworked marine diatoms especially abundant in DAZ-1a is characteristic of the freshwater diatom assemblages of the BIL and Ancylus Lake (Davydova, 1985; Ludikova, 2017). These species were redeposited from the eroded Eemian Interglacial sediments widespread in the Ladoga area. The lowermost phase (DAZ-1a) might therefore represent the BIL period. This is confirmed by the lowest LOI values in the corresponding part of the sediment sequence indicating mineral sedimentation in the basin. The presence of typical Ancylus Lake taxa in DAZ-1b suggests that the assemblages formed during the Ancylus stage of the Baltic, as BZL received the Ancylus waters from the Heinjoki Strait that connected Ancylus Lake to Lake Ladoga. The width of the connection can be estimated based on finds of Ancylus sediments in small lakes and terrestrial sections and outcrops. They give an estimate of ca. 20-30 km. The length of the Ancylus-Ladoga connection can be estimated to not have exceeded 80 km, which is approximately the present distance from the Gulf of Finland to Lake Ladoga in the northern part of the Karelian Isthmus. In the lowermost part of the pollen data (PAZ-1), Betula, Salix, and herb pollen such as Artemisia and Chenopodiaceae dominate.

The next stage in the evolution of BZL starts after Ladoga's isolation from Ancylus Lake (DAZ-2). The isolation from Ancylus Lake with the subsequent significant regression has led to a steady increase in the organic matter content of the sediments. A radiocarbon dating obtained from the level at the beginning of DAZ-2 (670 cm; Poz-77598) resulted in a radiocarbon age of 7550-7330 BC. The dating agrees closely with the earlier estimate of 8100-8200 BC for the termination of the Ancylus transgression (Andrén et al., 2011; Rosentau et al., 2013; Saarnisto, 2008). The decrease in the LOI values at 710 cm (ca. 8000 BC, age-depth model) against the background of a general LOI rise along the profile is probably associated with the regression of Ancylus Lake and the subsequent re-formation of the banks with concomitant erosion. After this phase, calm hydrodynamic conditions prevail as the lake was a remote bay of Lake Ladoga and connected to it through a system of channels and lakes.

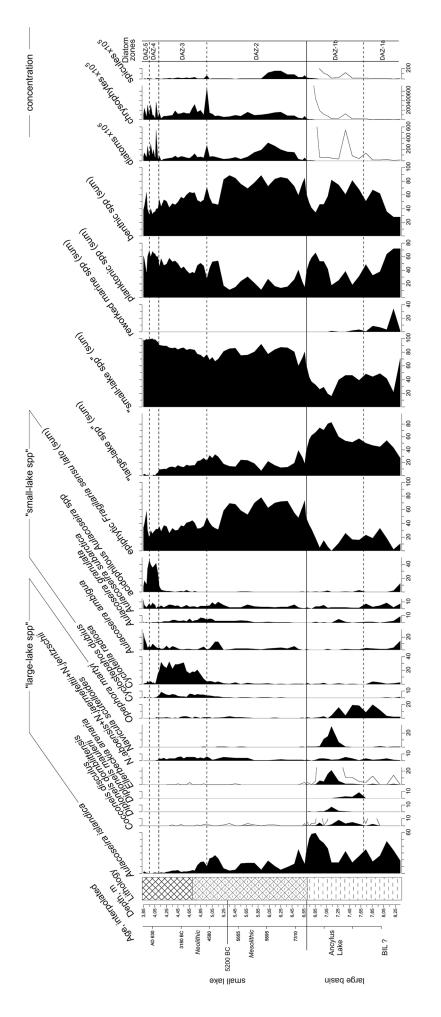
The lowering of the water level favored the growth of benthic species. The highest diatom concentrations observed in the earlier post-isolation phase (lower DAZ-2) result from extensive epiphyte production and suggest abundant macrophyte vegetation. The highest sponge spicule concentrations, if *in situ*, provide evidence of clearer aquatic environments. There are no archaeological indications of human presence from this period, and the settlement traces on the western shore of the lake have been dated at the earliest to the 7th millennium BC onwards.

Neolithic period and human impact

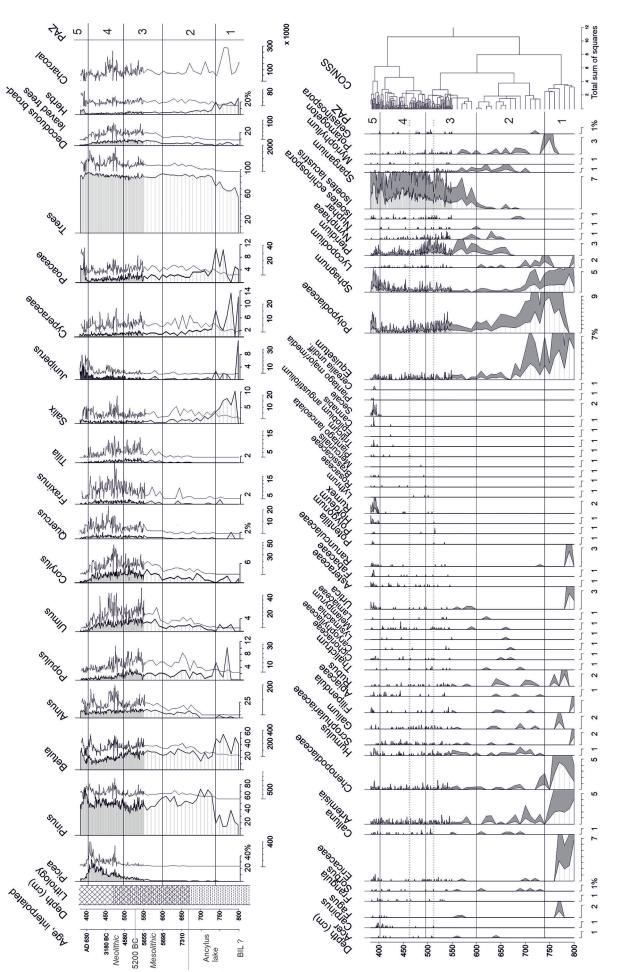
The beginning of the Neolithic was a period of substantial environmental change. In general, the Litorina transgression (with a maximum around 5500–5300 BC) directly affected the Baltic coast of the Karelian Isthmus (Gerasimov and Subetto, 2009; Miettinen, 2004; Miettinen et al., 2007; Saarnisto, 2003; Sapelko et al., 2008). The decrease in total benthic diatom abundance between 5700 and 4700 BC (Poz-77602 and Poz-77603; upper DAZ-2) in BZL may indicate some water level rise in the lake, which might be indirectly connected to the Litorina transgression and the proposed increase in catchment area (Gerasimov and Subetto, 2009; Sapelko et al., 2008). At the same time, the spread of *Picea abies* marks a significant change in the ecosystem (Giesecke et al., 2014; Sapelko et al., 2008; Seppä et al., 2009a). The gradual increase of *Picea* is visible in the pollen data from ca. 5800 BC onwards, and by 4480 BC it already makes up 7% of the

Table 2. The descriptions of the diatom zones (DAZ) and local pollen assemblage zones (PAZ) at Lake Juoksemajärvi. In poller	۱,
anthropochores, i.e. species not belonging to the native flora are shown in bold type.	

Diatom		Pollen		
DAZ depth (cm) Age	DAZ description	Local PAZ depth (cm) Age	PAZ description	
5 385–395 cm Medieval/modern – AD 1300	Diatom concentrations decrease to tens of millions of valves g ⁻¹ . The proportion of acidophilous taxa drops signifi- cantly. Alkaliphilous taxa (planktonic Aulacoseira ambigua, Fragilaria crotonensis, and benthic Staurosira venter and Staurosirella pinnata) are the most numer- ous in this subzone.	5 385-402 cm Medieval/ modern - AD 285	Mean land pollen conc.: 588 430 Mean charcoal conc.: 463 150 AP: 91%, NAP: 5%, QM trees: 0.8 % Of spores and aquatics, <i>Isoetes lacustris</i> (4%), <i>Sphagnum</i> (1%), Polypodiaceae (0.8%), <i>Pteridium</i> (0.3%)	
4 395-412 cm AD 1300-1460 BC 3 412-496 cm 1460-4480 BC	DAZ is characterized by another increase in diatom concentrations, >100 000 000 valves g ⁻¹ , although their values fluctuate significantly. Proportions of circumneutral and alkaliphilous taxa (planktonic Aulacoseira granulata, A. islandica, C. du- bius, C. radiosa and benthic Achnanthes spp, Navicula spp), as well as the total abundance of "large-lake species" decreases to almost zero. Acidophilous taxa (planktonic Aulacoseira alpigena, A. humilis, A. lacustris, A. lirata, A. perglabra, and epiphytic Eunotia spp) increase notably. The composition of diatom assemblages changes significantly as planktonic Cyclotella radiosa becomes a dominant species (up to 33%).	4 402–496 cm AD 285–BC 4480	Mean land pollen conc.: 790 200 Mean charcoal conc.: 752 550 AP: 91%, NAP: 2%, QM trees: 5% Dominance of <i>Pinus</i> (50%), <i>Betula</i> (17.3%), <i>Picea</i> (14%), and <i>Alnus</i> (9.4%), Noble deciduous trees show decreasing trend throughout the zone. <i>Juniperus</i> at an increased level until 3250 BC (452 cm). Anthropochores in this zone include: <i>Plantago lanceolata</i> 940 BC (409 cm), <i>Plantago lanceolata</i> 2240 BC (422 cm), <i>Cannabis</i> 2310 BC (424 cm), <i>Triticum</i> 2480 BC (429 cm), <i>Plantago lanceolata</i> 3615 BC (463 cm) Of spores and aquatics, <i>Isoetes lacustris</i> (3.4%), Polypodia- ceae (0.4%), <i>Pteridium</i> (0.3%). and <i>Sphagnum</i> (0.3%) occur regulaty.	
	The relative abundance of planktonic <i>Cyclostephanos dubius</i> increases as well. The proportion of previously abundant <i>A. islandica</i> decreases (1–5%). The total planktonic rise (to 58%) is also characteristic for the subzone. Epiphytic <i>S. construens</i> drops to 1–5%.		regularly. Epilobium angustifolium 2310 BC (424cm)	
2 496–670 cm 4480–7540 BC	Diatom concentrations increase notably. Their high- est values, >100 000 000 valves g ⁻¹ , are characteris- tic of the lower part (~6.50 to ~4.75 m). Within the same interval, high concentrations of chrysophyte cysts and sponge spicules are also observed. The abundances of the Ancylus Lake taxa decrease drastically and most of them disappear completely from the record. Accordingly, the overall propor- tion of "large-lake species" decreases more than threefold. These are represented mainly by A. <i>islandica</i> , contributing to 4-36% of the total diatom assemblages, and benthic Achnanthes joursacense, A. ostrupii, Navicula aboensis, N. jaernefeltii, and N. jentzschii. The total abundance of "small-lake species" rises up to 80%, mostly at the expense of epiphytic Staurosira construens and Staurosirella pin- nata and other Fragilaria sensu lato. A notable peak in siliceous microfossil concentrations is observed at the boundary between DAZ-2 and DAZ-3.	496–600 cm	Mean land pollen conc.: 587 130 Mean charcoal conc.: 823 240 AP: 88.6%, NAP: 3.2%, Noble deciduous trees: 7%, Dominance of <i>Pinus</i> (45%), <i>Betula</i> (26%), and <i>Alnus</i> (11%) <i>Picea</i> pollen starts to increase from the middle of the zone onwards, reaching c. 7% by the end of the zone. Increase in <i>Juniperus</i> from the end of the zone 4600 BC (501 cm) Anthropochores in this zone include: Hordeum -type 4880 BC (513 cm) Of spores and aquatics, <i>Isoetes lacustris</i> (2.2%), <i>Pteridium</i> (0.7%), Polypodiaceae (0.7%), and <i>Sphagnum</i> (0.3%) occu regularly, <i>Equisetum</i> 0.1% <i>Rumex</i> : 4600 BC (501 cm), <i>Rumex</i> : 4800 BC (509 cm) <i>Gelasinospora</i> spores	
l 670–835 cm Prior to 7540 BC	The diatom concentrations are generally low, < 100 000 valves g ⁻¹ , increasing to several millions in the upper part of DAZ-1b. The total proportion of "large-lake species" in DAZ-1a (835–770 cm) exceeds 40%, of which planktonic <i>Aulacoseira islandica</i> is the most abundant. Reworked marine taxa (mainly <i>Chaetoceros</i> spp resting spores) contribute up to 34% of the total diatom assemblage in DAZ-1a , decreasing upward. In DAZ-1b (770–670 cm), the relative abundance of "large-lake species" further increases to 80%. Besides planktonic <i>A. islandica</i> , the dominant species in the "large-lake" group (up to 60%), some typical Ancylus Lake taxa (e.g. benthic <i>Cocconeis disculus</i> , <i>Diploneis domblittensis</i> , <i>D. maulerii</i> , <i>Ellerbeckia arenar- ia</i> , <i>Navicula scutelloides</i> , <i>Opephora martyi</i> etc.) appear in the diatom record or increase in abundance.	2 600–740 cm BC 6590–9500 I 740–835 cm 9500 BC–	Mean land pollen conc.: 415 900 Mean charcoal conc.: 782 600 AP: 90.8%, NAP: 4.8%, Noble deciduous trees: 2.8% Dominance of <i>Pinus</i> (57.7%), <i>Betula</i> (25.4%), and <i>Alnus</i> (7.6% is present from 690 cm onwards). Of spores and aquatics, <i>Equistum, Polypodium</i> and <i>Sphag-</i> <i>num</i> are most abundant, diminishing toward the upper end of the zone Mean land pollen conc.: 27 900 Mean charcoal conc.: 1684 000 AP: 69.8%, NAP: 17.7%, Noble deciduous trees: 2.1% Dominance of <i>Betula</i> (43%), <i>Pinus</i> (22.7%) and NAP (17.4%) with Cyperaceae (6.3%), Poaceae (4.5%), Erica- ceae (2.5%), Chenopodiaceae (2.5%), and <i>Artemisia</i> (2.3% as most abundant <i>Salix</i> : 6% Of spores and aquatics, <i>Equisetum</i> (3.9%),	







large basin

small lake

vegetation. The climate developed toward the optimum; the highest Holocene Thermal Maximum (HTM) summer temperatures and the lowest relative humidity in Fennoscandia are recorded around 4000 BC (Heikkilä et al., 2010; Salonen et al., 2014; Seppä et al., 2009b).

Both diatom and pollen data show a distinct change starting from 496 cm upwards. In diatom data, this marks the beginning of DAZ-3 and in pollen data the beginning of PAZ-4. According to the interpolation of the time depth curve, this event dates to ca. 4480 BC. In the diatom data, there is a notable shift from Aulacoseira to Cyclotella predominance within the planktonic group. Increased abundances of eutrophic Cyclostephanos dubius and Cyclotella radiosa apparently indicate an increase in some nutrient levels. The gradually increasing proportion of total planktonic species might be also related to the water level rise. In the pollen data, the most notable change is a clear decrease in Betula and Populus pollen percentages and an increase in Juniperus. In fact, the increase in Juniperus is recorded already 5 cm lower (4600 BC onwards, according to interpolation), associated with a single Rumex pollen (dating to 4600 BC). Juniperus is an indicator of open heliophilous conditions, that is, it thrives in open areas and improved light conditions. In the Iron Age context in eastern Fennoscandia, it is usually connected to the appearance of grazing animals (Behre, 1981; Pykälä, 2007), but there is no evidence of domestic grazing animals in the osteological analyses conducted on material from BZL or eastern Fennoscandia during the Early and Middle Neolithic (Seitsonen et al., 2017). It can still be hypothesized that increased openness in the landscape and an increase in eutrophic conditions from 4600 BC, and more clearly from 4480 BC, relate to increased human activity and prolonged human occupation in the surroundings of BZL. The increase in eutrophic conditions is not likely to be a natural process, because a gradual rise in the water lever of Lake Ladoga (when the level of BZL is also thought to increase) could not result in eutrophication. Intensified human presence is also verified by the occurrence of other pollen taxa that are introduced and do not belong to the native flora, such as a pollen of *Hordeum* type dating to 4880 BC and concurrent with Rumex dating to 4800 BC. This is the oldest Cerealia pollen recorded thus far on the Karelian Isthmus. Pollen of Plantago lanceolata is dated to 3615 BC; it does not belong to the natural vegetation and is a good indicator of human land use (Behre, 1981; Hjelle et al., 2006).

In the charcoal data, a high fire frequency of about 940 years is recorded between 4090 BC and 3150 BC, suggesting the intentional use of fire by local populations. Apart from "domestic use", fire has been exploited in the direct procurement of food. It has frequently been used for clearing vegetation to promote and stimulate the colonization and growth of particular (early successional stage) species of edible plants (Scherjon et al., 2015; Smith, 2011). Archaeobotanical data from Stone Age sites in mainland Finland shows that various nuts, fruits, roots, and seeds originating from wild plants were gathered especially in the southern parts of the country (Vanhanen and Pesonen, 2015). Edible plant species present in Finnish macrofossil materials that have a competitive advantage in the early successional communities and therefore benefit from forest fires include Rubus idaeus (raspberry), Juniperus communis (juniper), Corylus avellana (hazel), Fragaria vesca (wild strawberry), Filipendula vulgaris (dropwort root tubers), Prunus padus (bird cherry), Chenopodium album (fat hen), Rumex (sorrel) species, and Poaceae (grass family). Another reason for intentional burning is to create grazing lands for game. Burning creates environments - young forests and small-scale local openings in the wooded landscape - that are preferred by large ruminants, such as elk.

The beginning of high local fire frequency, however, overlaps temporally with the proposed outbreak of the River Vuoksi. Earlier, it has been speculated that the Lake Saimaa outbreak of the River Vuoksi and the start of the progressive rise in the level of Lake Ladoga immediately after 4000 BC might have caused the water level to rise by a meter or two (Saarnisto, 2003). Although the River Vuoksi breakthrough is not directly inferred from the diatom record, the peak in the concentrations of all groups of siliceous microfossils around the transition from DAZ-2 to DAZ-3 (ca. 4480 BC) might indicate a short-term critical event. Further increase in the relative abundance of planktonic taxa (DAZ-3) could result from the rising water level in the lake, probably in response to the Ladoga transgression. The proportion of "largelake species" does not show any major changes, though. However, the pollen data shows an increase in the pollen concentrations of major tree taxa simultaneously with an increase in charcoal particles (ca. 4090-3150 BC). This increase in pollen concentrations as well as charcoal particles may be connected to changes in the deposition environment (rise in water level) and the subsequent redeposition of charcoal (and pollen) from the shores rather than the intentional use of fire by local populations.

From ca. 3510 BC onwards, a clear decrease in *Picea* forests is recorded, lasting until ca. 2845 BC. In contrast to the natural process in the boreal forest zone of northern Europe, where the *Picea* population gradually increased from the time of the initial expansion (Seppä et al., 2009a), this local decrease in *Picea* is very abrupt and unnatural, strongly suggesting anthropogenic causes. As the increased local fire frequency and decrease in spruce partially overlap, it is plausible that the use of fire was focused specifically on spruce-dominated areas around BZL.

The cessation in the intensified period of fire (ca. 3150 BC) is practically simultaneous with the drop of *Juniperus* values back to the preceding levels (ca. 3250 BC). In a broader sense, this can be interpreted as a general decrease in human impact from ca. 3250–3150 BC onwards. Despite the general diminishing of signs of human activity, the proportion of spruce forests stays low until ca. 2845 BC, suggesting a continuation of human activity that is especially focused on spruce-dominated areas.

Archaeological material from the BZL basin corresponds relatively well with palaeoecological observations of human impact. In general, the early signs can be placed in the context of Sperrings Ware; nevertheless, pottery from the western shore of the lake has features more typical of the older phase of Sperrings Ware, predominantly dating prior to 4400 BC. The few pieces of pottery resembling Pit Comb Ware are too vague to consider as evidence of increased human presence.

Typical Comb Ware that provides evidence of human activity in the early 4th millennium BC has been found in many places around the lake, and some of the housepits on the western shore may belong to this time. The housepits on the 24-m terrace have predominantly been connected to the subsequent asbestos- and organic-tempered wares, even if no pottery belonging unquestionably to these types was found in the excavations. However, human activity related to asbestos-tempered Pöljä Ware is present at the Pitkäjärvi site ca. 3 km SSE of the coring site, where investigations have also revealed a probable housepit of this period (Pälsi, 1918; Seitsonen, 2006). Except for the scattered radiocarbon datings, there is basically no archaeological material dating indubitably to the 3rd millennium BC, either.

Pithouses are typical of the 4th and early 3rd millennia BC. Their large numbers – sometimes housepits even occur in villagelike clusters – have been interpreted as reflecting a growing degree of sedentism (Mökkönen, 2011). Increasing sedentism, that is, occupying same locations for prolonged periods within a year, as well as the recurrent use of the same places, naturally has a heavier impact on the environment. Deforestation and the opening of the landscape, well visible in the BZL pollen data between 4480 BC and 3250 BC, may result partly from clearing the immediate surroundings of settlement sites and acquiring firewood and building material, partly from subsistence-related activities.

Intensified human activity and prolonged human occupation, visible in the BZL pollen data between 4480 BC and 3250 BC, closely agree with the pollen results from Lake Huhdasjärvi, situated about 180 km to the west in eastern Finland. Here, the most active land use phase was likewise dated to between ca. 4400 and 3200 BC (Alenius et al., 2013, 2017). Around Lake Huhdasjärvi, an important part of human activity seems to have been connected with producing fibers from hemp and lime. Similarly, the mosaic of land use activity at Lake Huhdasjärvi resulted in an increase of open patches in the forest where light-demanding Juniperus and other apophytes, such as Plantago major/media, Caryophyllaceae, and Rumex could grow. Barley was also grown sporadically during this period around Lake Huhdasjärvi: Hordeum-type pollens were dated to ca. 4260 BC and to 3960 BC, suggesting that knowledge of agriculture had reached the area. However, the livelihood was still based on foraging throughout the period.

Indications of changing land use

During the final centuries of the Stone Age, a new phase of land use began, as several anthropogenic indicators appear in the pollen data. Dating to ca. 2480 BC (age-depth model), a pollen of *Triticum* type is recorded in the sediment, indicating sporadic cultivation. This is followed by *Cannabis* and *Plantago lanceolata* pollens dating to ca. 2310 BC and 2240 BC. From ca. 2170 BC, a sudden and pronounced decrease in *Pinus* values is recorded, suggesting the felling of pine forest. After 1900 BC, the palaeoecological record breaks in BZL because there is interruption in the sedimentation.

Archaeological material from BZL provides no information on the period in question: only a few radiocarbon datings without clearly accompanying find material are known from the excavations conducted in the area. This is a common trend in much of the inland region, where the archaeological signal of human activity weakens toward the end of the 3rd millennium BC. The reasons given for this include the increasingly deteriorating climate (also the 4.2 kyr event) and the subsequent depopulation, but also the adoption of archaeologically less visible ways of living and material culture (Lavento, 2015; Mökkönen, 2011).

Interestingly, however, palaeoecological records often provide evidence of human presence (cultivation) in areas where diagnostic (or any) archaeological assemblages are missing. The pollen data from Finland shows quite a diverse range of evidence connected to agriculture from around 2200 BC onwards (Alenius, 2007, 2008; Alenius et al., 2009; Augustsson et al., 2013; Tolonen, 1980; Vuorela, 1999; Vuorela and Lempiainen, 1988, see also Taavitsainen et al., 1998). Also, the earliest sure appearance of livestock (as determined based on osteological material) dates to the end of the Stone Age, ca. 2500–1950 BC (Bläuer and Kantanen, 2013). Dairy lipids have been detected on Corded Ware Pottery of the 3rd millennium BC (Cramp et al., 2014). All this indicates that the custom of cultivation (and animal husbandry) was becoming more common in north-eastern Europe during this time.

Outbreak of the River Neva: End of the record

The outbreak of the River Neva between 1460 and 1300 BC (Saarnisto and Grönlund, 1996; see also Kuznetsov et al., 2015) dropped the water level of BZL about 3 m to its present elevation (17.2 m). In BZL, the outbreak of the River Neva caused a profound decrease in the deposition rate and an increase in mineral matter content after 414 cm (ca. 1811 BC; Poz-83565), visible in the age-depth model and LOI curve and most likely reflecting the redeposition of sediment from freshly exposed land areas. It is plausible that the lowering of the water level caused strong erosion processes and that sedimentation was

interrupted by the redeposition of material into deeper parts of the basin due to the new hydrodynamic conditions following the isolation. Human land use in the area can therefore be followed only until the beginning of the Bronze Age, ca. 1900–1740 BC. A substantial decrease in the proportion of "large-lake species" from the beginning of DAZ-4 (412 cm) appears to indicate that Ladoga waters no longer penetrated the lake basin (Ludikova 2015), and the predominance of acidophilous planktonic *Aulacoseira* taxa in the BZL diatom record suggests the paludification of the lake. The increase in humic substances lowered water transparency, which prevented the expansion of benthic diatoms and caused the predominance of *Aulacoseira* species, which are also known to tolerate lower water transparency (Camburn and Kingston, 1986; Siver and Kling, 1997).

The uppermost pollen and diatom zones (PAZ-5, DAZ-5) are deposited after the interruption of sedimentation caused by the lowering of the water level, and according to radiocarbon dating (396 cm; Poz-83563), they date to medieval times, ca. AD 1300. In the diatom record, DAZ-5 is characterized by slightly alkaline meso-eutrophic conditions, and the pollen data shows a cultural, open landscape dominated by hay fields and open meadows and the cultivation of *Secale* and *Triticum*. Again, no archaeological material is known from the BZL area itself, but the immediate surroundings form the core area of the so-called Late Iron Age and early medieval Karelian culture (Laakso and Belskiy, 2018; Uino, 1997).

Conclusions

This article contributes to the discussion of Neolithic land use and human impact in the boreal zone of north-eastern Europe. The stages of the Baltic Sea and the resulting changes in the water level have influenced the landscape and living environment of Neolithic populations on the Karelian Isthmus. During the Neolithic, the water level has been at approximately 20 m, and therefore the pollen source area is relatively large. This could decrease the visibility of rare pollen types and pollen originating from poorly dispersed pollen types, as a substantial amount of pollen comes from regional sources rather than local ones. The pollen data nevertheless demonstrates the large-scale effect that human activity has had on vegetation around the lake, such as a shift to more open, heliophilous conditions from 4600–4480 BC onwards until ca. 3200 BC.

Archaeological data indicates that the BZL area was occupied in the Late Mesolithic, at the Litorina stage, sometime after 7000 BC. Human presence is attested during the Early Neolithic between the Litorina transgression maximum and the Vuoksi breakthrough, as well as during the following millennium, the Middle Neolithic. The archaeological signal weakens with the onset of the Late Neolithic, the 3^{rd} millennium BC, even though possible anthropogenic influence is suggested by some pollen and ${}^{14}C$ data.

Several points are of interest here. First, based on the present data, human habitation in the BZL area can be proven only 2 millennia after the initial colonization of the Karelian Isthmus – it cannot be judged here whether this is the result of research bias or something else. Second, the suggested increasing human activity and prolonged human occupation observed in pollen data from both BZL and Huhdasjärvi (situated about 180 km apart) from ca. 4400 BC to 3200 BC warrants further discussion. Traditionally, a major socio-cultural transformation has been dated to the turn of the 5th and 4th millennia: Typical Comb Ware appears with a new kind of rich material culture reflecting wide exchange networks, new ritual practices, and new ways of acting in the environment. The results presented here nevertheless indicate that changes could already have taken root since the mid-5th millennium BC onwards, including new ways of utilizing the environment, perhaps also in the field of subsistence, even though the livelihood was based on foraging throughout the period. Third, the concurrent termination of signs of high anthropogenic impact in the two lake areas is interesting. This happens practically simultaneously with the spread of Corded Ware and may hypothetically demonstrate the effect that the appearance of this new culture in the coastal areas of the Baltic Sea had on the native societies, their networks, and their ways of life. However, despite the general paucity of archaeological material in many (inland) areas, palaeoecological data provides evidence of continuing and intensifying anthropological impact especially toward the end of the 3rd millennium BC.

Acknowledgements

We thank the three anonymous reviewers for constructive comments and suggestions for inproving the manuscript.

Funding

The author(s) received the following financial support for the research, authorship, and/or publication of this article: The study was financed by the Academy of Finland through the Academy Research Fellow project "Land use, cultivation and animal husbandry during the Neolithic in North-Eastern Europe between c. 6000 and 1000 BC" granted to Teija Alenius (project 274851, 1.9.2014–31.8.2019). Part of the study was carried out within the framework of the State Research Program of the Institute of Limnology, RAS No. 0154-2019-0001. The archaeological overview was produced within the project "Phenomenon of Asbestos Ware in pottery traditions of Eastern Europe: making and use technology, structure of interregional contacts" supported by the Russian Science Foundation, #19-18-00375, as well as "The Helsinki University Humanities Project" (Faculty of Arts, UH).

ORCID iDs

Alenius T D https://orcid.org/0000-0003-2965-5177 Gerasimov D D https://orcid.org/0000-0002-3195-3715 Nordqvist K D https://orcid.org/0000-0001-8696-1707

Supplemental material

Supplemental material for this article is available online.

References

- Adaev VN (2017) Peoples of the North and their impact on West Siberian landscape transformation. *I International Conference "Arctic Archaeology"*. Salekhard, November 19–22, 2017. Abstracts. Yekaterinburg, pp. 21–22.
- Alenius T (2007) Environmental change and anthropogenic impact on lake sediments during the Holocene in the Finnish – Karelian inland area. Academic dissertation, University of Helsinki, Publications of the Department of Geology.
- Alenius T (2008) The palaeoecological study of three mires on the island Kemiönsaari, SW Finland. Appendix 1. In: Asplund H (ed.) Kymittæ. Sites, centrality and long-term settlement change in the Kemiönsaari region in SW Finland. *Turun yliopiston julkaisuja*. Annales Universitatis Turkuensis. Sarja B osa 312 Humaniora.
- Alenius T, Grönlund E, Simola H et al. (2004) Land-use history of Riekkalansaari Island in the northern archipelago of Lake Ladoga, Karelian Republic, Russia. *Vegetation History and Archaeobotany* 13: 23–31.
- Alenius T, Lavento M and Saarnisto M (2009) Pollen-analytical results from lake Katajajärvi – aspects of the history of settlement in the Finnish Inland regions. *Acta Borealia* 26(2): 136–155.

- Alenius T, Mökkönen T, Holmqvist E et al. (2017) Neolithic landuse in the Northern Boreal Zone: High-resolution multiproxy analyses from lake Huhdasjärvi, South-Eastern Finland. Vegetation History and Archaeobotany 26: 469–486.
- Alenius T, Mökkönen T and Lahelma A (2013) Early Farming in the Northern Boreal Zone: Reassessing the history of land use in South Eastern Finland through high-resolution pollen analysis. *Geoarchaeology: An International Journal* 28(1): 1–24.
- Andrén T, Björck S, Andren E et al. (2011) The development of the Baltic Sea Basin during the last 130 ka. In: Harff J, Björck S and Hoth P (eds) *The Baltic Sea Basin. Central and Eastern European Development Studies*. Berlin: Springer-Verlag, pp. 75–97.
- Augustsson A, Gaillard M-J, Peltola P et al. (2013) Effects of land use and climate change on erosion intensity and sediment geochemistry at lake Lehmilampi, Finland. *The Holocene* 23(9): 1247–1259.
- Barker G (2006) *The Agricultural Revolution in Prehistory: Why Foragers Become Farmers?* Oxford: Oxford University Press.
- Behre K-E (1981) The interpretation of anthropogenic indicators in pollen diagrams. *Pollen Spores* 23(2): 225–245.
- Bennett KD and Willis KJ (2001) Pollen. In: Smol JE, Birks HJB and Last WM (eds) *Tracking Environmental Change Using Lake Sediments*, vol 3. Dordrecht: Kluwer, pp 5–32.
- Beug H-J (2004) Leitfaden der Pollenbestimmung fur Mitteleuropa und angrenzende Gebiete. Pfeil, Munich.
- Bläuer A and Kantanen J (2013) Transition from hunting to animal husbandry in Southern, Western and Eastern Finland: New dated osteological evidence. *Journal of Archaeological Science* 40(4): 1646–1666.
- Boivin NL, Zeder MA, Fuller DQ et al. (2016) Ecological consequences of human niche construction: Examining longterm anthropogenic shaping of global species distributions. *Proceedings of National Academy of Sciences* 113(23): 6388–6396:
- Bronk-Ramsey C (2008) Deposition models for chronological records. *Quaternary Science Reviews* 27(1–2): 42–60.
- Bronk-Ramsey C (2009) Bayesian analysis of radiocarbon dates. *Radiocarbon* 51(1): 337–360.
- Camburn KE and Kingston JC (1986) The genus *Melosira* from soft-water lakes with special reference to northern Michigan, Wisconsin and Minnesota. In: Smol JP, Battarbee RW, Davis RB and Meriläinen J (eds) *Diatoms and lake acidity*. Dordrecht: Dr. W. Junk Publishers, pp. 17–34.
- Cramp LJE, Evershed RP, Lavento M et al. (2014) Neolithic dairy farming at the extreme of agriculture in northern Europe. *Proceedings of the Royal Society B* 281(1791): 20140819.
- Davydova NN (1985) Diatomov'ye vodorosli Indicatory prirodnykh usloviy vodoemov v golotsene Leningrad: Nauka, p. 240.
- Dolukhanov PM, Subetto DA, Arslanov KhA et al. (2009) The Baltic Sea and Ladoga Lake transgressions and early human migrations in North-western Russia. *Quaternary International* 203: 33–51.
- Dolukhanov PM, Subetto DA, Arslanov KhA et al. (2010) Holocene oscillations of the Baltic Sea and Lake Ladoga levels and early human movements. *Quaternary International* 220: 102–111.
- Erdtman G, Berglund B and Praglowski J (1961) An introduction to a Scandinavian pollen flora. *Grana Palynologica* 2(3): 3–86.
- Fagri K and Iversen J (1989) Which plant? Identification keys for the northwest European pollen flora. In: Fagri K, Kaland POE and Krzywinski K (eds) *Textbook of pollen analysis*, 4th ed. Chichester: Wiley.
- Gerasimov D and Kriiska A (2018) Early-Middle Holocene archaeological periodization and environmental changes in

the eastern Gulf of Finland: Interpretative correlation. *Quaternary International* 465(B): 298–313.

- Gerasimov DV and Kul'kova MA (2003) Khronologicheskaya atributsiya arkheologicheskikh kompleksov mnogosloynykh pamyatnikov Silino i Bol'shoe Zavetnoe 4 na Karel'skom peresheyke po geokhimicheskim dannym. In: Timofeyev VI and Sinitsyna GV (eds) Neolit – eneolit yuga i neolit severa Vostochnoy Evropy. St. Petersburg: Institute for the History of Material Culture RAS, pp. 181–192.
- Gerasimov DV, Lisitsyn SN and Timofeyev VI (2003) Materialy k arkheologicheskoy karte Karel'skogo peresheyka (Leningradskaya oblast'). Pamyatniki kamennogo veka i perioda rannego metalla. St. Petersburg: Institute for the History of Material Culture RAS.
- Gerasimov DV and Subetto DA (2009) Istoriya Ladozhskogo ozera v svete arkheologicheskikh dannykh. Izvestiya Rossiyskogo gosudarstvennogo pedagogicheskogo universiteta im. A.I. Gertsena 106, pp. 37–49.
- Giesecke T, Basil Davis B, Brewer S et al. (2014) Towards mapping the late quaternary vegetation change of Europe. *Vegetation History and Archaeobotany* 23: 75–86.
- Grimm E (1987) CONISS: A fortran 77 program for stratigraphically constrained cluster analysis by the method of incremental sum of squares. *Computers & Geosciences* 13(1): 13–3.
- Grimm EC (1991) *TILIA and TILIA-GRAPH*. Springfield: Illinois State Museum.
- Golyeva A (2001) Biomorphic analysis as a part of soil morphological investigations. *Catena* 43(3): 217–230.
- Gurina NN (1973) Nekotorye obshchie voprosy izucheniya neolita lesnoy i lesostepnoy zony Evropeyskoy chasti SSSR. In: Gurina NN (ed.) *Etnokul'turnye obshchnosti lesnoy i lesostepnoy zony Evropeyskoy chasti SSSR v epokhu neolita*. (Materialy i issledovaniya po arkheologii SSSR 172). Leningrad: Nauka, pp. 7–21.
- Halinen P, Seitsonen O, Seitsonen S et al. (2008) Excavations at the Juoksemajärvi Westend Stone Age dwelling site in 2002.
 In: Lavento M and Nordqvist K (eds) *Karelian Isthmus – Stone Age Studies in 1998–2003: 235–265.* (Iskos 16). Helsinki: The Finnish Antiquarian Society.
- Haworth E (1988) Distribution of diatom taxa of the old genus Melosira (now mainly Aulacoseira) in Cumbrian waters. In: Round F (ed.) Algae and Aquatic Environment. Bristol: Biopress, pp. 138–168.
- Hedenström A and Risberg J (1999) Early Holocene shore-displacement in southern central Sweden as recorded in elevated isolated basins. *Boreas* 28(4): 490–504.
- Heikkilä M, Edwards TWD, Seppä H et al. (2010) Sediment isotope tracers from lake Saarikko, Finland, and implications for Holocene hydroclimatology. *Quaternary Science Reviews* 29(17): 2146–2160.
- Hjelle KL, Hulfthammer AK and Bergsvik KA (2006) Hesitant hunters: The introduction of agriculture in western Norway. *Environmental Archaeology* 11(2): 147–170.
- Jouse AP (1961) Diatomovye vodorosli v morskikh i kontinentalnykh otlozheniyakh golotsenovogo vozrasta. In: Neystadt MY and Gudelis V (eds) Voprosy golotsena. Vilnus, pp. 115–139.
- Juggins S (2007) C2 Version 1.5 User guide. Software for ecological and palaeoecological data analysis and visualisation. Newcastle upon Tyne: Newcastle University, p. 73.
- Jussila T, Kriiska A and Rostedt T (2012) Saarenoja 2: An early mesolithic site in south-eastern Finland: Preliminary results and interpretations of studies conducted in 2000 and 2008– 10. *Fennoscandia Archaeologica* 29: 3–28.
- Krammer K and Lange-Bertalot H (1986–1991) Bacillariophyceae. In: Ettl H, Gerloff J, Heying H et al. (eds) Süßwasserflora von Mitteleuropa, Band 2/1–4, Stuttgart: G. Fisher Verlag.

- Kennett D, Anderson A, Prebble M et al. (2006) Prehistoric human impacts on Rapa, French Polynesia. *Antiquity* 80(308): 340–354.
- Kulkova MA, Gusentsova TM, Sapelko TV et al. (2014). Geoarchaeological investigations on the development of the Neva River delta (Gulf of Finland) during the Holocene. *Journal of Marine Systems* 129: 19–34.
- Kulkova M, Mazurkevich A and Gerasimov D (2015). Stone Age archaeological sites and environmental changes during the Holocene in the NW region of Russia. In: Harff J, Bailey G and Lüth F (eds) *Geology and Archaeology: Submerged Landscapes of the Continental Shelf*. London: Geological Society Special Publications, p. 411.
- Kuznetsov DD, Subetto DA, Sapelko TV et al. (2015) Gidrograficheskaya set' severnoy chasti Karerl'skogo peresheyka b golotsene po dannym o stroenii otlozheniy malykh ozer. *Geomorfologiya* 2015(1): 54–69.
- Laakso V and Belskiy SV (2018) The Kalmistomäki Cemetary of The Kylälahti Pogost in Hiitola, Karelia: Archaeological Materials from Excavations in 2006–2009. (Archaeologia MediiAevi Finlandiae XXV) Turku: Suomen keskiajan arkeologian seura.
- Lavento M (2015) Pronssi- ja varhaismetallikausi. In: Haggrén G, Halinen P, Lavento M et al. (eds) *Muinaisuutemme jäljet: Suomen esi- ja varhaishistoria kivikaudelta keskiajalle*. Helsinki: Gaudeamus, pp. 123–212.
- Lavento M, Halinen P, Timofeev V et al. (2001) An archaeological field survey of Stone Age and Early Metal Period settlement at Kaukola (Sevastyanovo) and Räisälä (Melnikovo) on the Karelian Isthmus in 1999. *Fennoscandia archaeologica XVIII*: 3–25.
- Ludikova AV (2015) Svidetel'stva srednegolotsenovoy transgressii Ladozhskogo ozera po dannym diatomovogo analiza. *Izvestiya RGO* 147(4): 38–51.
- Ludikova AV (2017) Diatomovye vodorosli pozdnelednikovykh otlozheniy Ladozhskogo ozera (Diatoms in the late glacial sediments of Lake Ladoga). In: Bolikhovskaya NS and Klyuvitkina TS (eds) "Aktual'nye problemy sovremennoy palinologii". Materialy XIV Vserossiyskoy palinologicheskoy konferentsii. Moscow: Moscow State University, pp. 163–165.
- Lõugas L, Kriiska A and Maldre L (2007) New dates for the Late Neolithic corded ware culture burials and early husbandry in the East Baltic region. *Archaeofauna* 16: 21–31.
- Miettinen A (2004) Holocene sea-level changes and glacio-isostasy in the Gulf of Finland, Baltic Sea. *Quaternary International* 120(1): 91–104.
- Miettinen A, Alenius T, Jansson H et al. (2007) Late Holocene sea-level changes along the coast of SW Finland, Baltic Sea. *Marine Geology* 242(1): 27–38.
- Miettinen J, Simola H, Grönlund E et al. (2005) Limnological effects of growth and cessation of agricultural land use in Ladoga Karelia: Sedimentary pollen and diatom analyses. *Journal of Paleolimnology* 34: 229–243.
- Moore PD, Webb JA and Collison ME (1991) *Pollen Analysis*. Oxford: Oxford University Press.
- Mökkönen T (2011) Studies on Stone Age housepits in Fennoscandia (4000–2000 cal BC). Changes in ground plan, site location, and degree of sedentism. Helsinki: Unigrafia.
- Mökkönen T and Nordqvist K (2019) Bulk stable isotope analyses of 14C dated carbonized crusts on the earliest potteries of north-eastern Europe. *Radiocarbon* 61(3): 817–830.
- Nordqvist K (2018) The Stone Age of north-eastern Europe 5500–1800 cal BC. Bridging the gap between the East and the West. Acta Universitatis Ouluensis, B Humaniora 160. Oulu: University of Oulu.

- Nordqvist K and Lavento M (2008) The archaeological research of Kaukola and Räisälä Parishes on Karelian Isthmus and the Location-analysis of the Stone Age Dwelling Sites in Kaukola-Räisälä -region. In: Lavento M and Nordqvist K (eds) Karelian Isthmus – Stone Age Studies in 1998–2003: 140–163. (Iskos 16). Helsinki: The Finnish Antiquarian Society.
- Nordqvist K, Seitsonen O and Lavento M (2009) Waterways and the stone age and early metal period studies on the Karelian Isthmus: The pre-World War II studies and research carried out by the University of Helsinki in 1998–2006. *Quaternary International* 203(1–2): 25–32.
- Oshibkina SV (2006) O rannem neolite v lesnoy zone. Tverskoy arkheologicheskiy sbornik 6(1). Tver: Tverskoy gosudarstvenniy ob"edinenniy muzey, pp. 248–253.
- Pälsi S (1918) Kaivaus Pitkäjärven kivikautisella asuinpaikalla Räisälässä v. 1915. *Suomen Museo* 25: 25–34.
- Pesonen P (2004) Neolithic pots and ceramics chronology: AMSdatings of Middle and Late Neolithic ceramics in Finland. In: Uino P (ed.) *Fenno-ugri et slavi 2002: Dating and chronol*ogy. (Museoviraston arkeologian osaston julkaisuja n:o 10). Helsinki: Museovirasto. pp. 87–97.
- Pykälä J (2007) Maintaining plant species richness by cattle grazing: mesic semi-natural grasslands as focal habitats. Publications in Botany from the University of Helsinki. N:o 36. Helsinki: University of Helsinki.
- Reille M (1992) *Pollen et spores d'Europe et d'Afrique du nord.* Marseille: Laboratoire de Botanique Historique et Palynologie.
- Reille M (1995) *Pollen et spores d'Europe et d'Afrique du nord, Supplement 1.* Marseille: Laboratoire de Botanique Historique et Palynologie.
- Reimer PJ, Bard E, Bayliss A et al. (2013) IntCal13 and Marine13 Radiocarbon Age Calibration Curves 0-50,000 Years cal BP. *Radiocarbon* 55(4): 1869–1887.
- Risberg J, Sandgren P and Andrén E (1996) Early Holocene shore displacement and evidence of irregular isostatic uplift northwest of Lake Vänern, western Sweden. *Journal of Paleolimnology* 15(1): 47–63.
- Rosentau A, Muru M, Kriiska A et al. (2013) Stone age settlement and Holocene shore displacement in the Narva-Luga Klint Bay Area, Eastern Gulf of Finland. *Boreas* 42(4): 912–931.
- Saarnisto M (2003) Karjalan geologia; Karjalan luonnonmaiseman synty. In: Saarnisto M (ed.) Karjalan synty. Viipurin läänin historia 1. Karjalaisen Kulttuurin Edistämissäätiö, Karjalan Kirjapaino Oy, pp. 21–80.
- Saarnisto M (2008) Emergence history of the Karelian Isthmus. In: Lavento M and Nordqvist K (eds) Karelian Isthmus – Stone Age Studies in 1998–2003: 128–139. (Iskos 16). Helsinki: The Finnish Antiquarian Society.
- Saarnisto M and Grönlund T (1996). Shoreline displacement of Lake Ladoga – New data from Kilpolansaari. *Hydrobiologia* 322: 205–215.
- Salonen JS, Luoto M, Alenius T et al. (2014) Reconstructing palaeoclimatic variables from fossil pollen using boosted regression trees: Comparison and synthesis with other quantitative reconstruction methods. *Quaternary Science Reviews* 88: 69–81.
- Sapelko T, Subetto D, Gerasimov D et al. (2008) Paleolimnology and Paleoenvironments of Lake Uzlovoye (Lake Ladoga Region, NW Russia). In: Novenko E, Spasskaya I and Olchev A (eds) Man and environment in boreal forest zone: Past, present and future. International Conference, July 24–29, Central Forest State Natural Biosphere Reserve, Russia, Institute of

Geography RAS, Institute of Ecology and Evolution RAS. Moscow, pp. 85–87.

- Sauer C (1971) Sixteenth century North America: The Land and the People as seen by the Europeans. Berkeley: University of California press, p. 320.
- Scherjon F, Bakels C, MacDonald K et al. (2015) Burning the land. An ethnographic study of off-site fire use by current and historically documented foragers and implications for the interpretation of past fire practices in the landscape. *Current Anthropology* 56(3): 299–326.
- Seitsonen O (2006) Räisälä Pitkäjärvi revisited New interpretations of the dwelling remains. In: Pesonen P and Mökkönen T (eds) Arkeologipäivät 2005: Arkeologia ja kulttuuri: uutta kivikauden tutkimuksessa. Helsinki: Suomen Arkeologinen Seura, pp. 138–145.
- Seitsonen O, Nordqvist K, Gerasimov DV et al. (2012) 'The good, the bad, the weird': Stone age and early metal period radiocarbon dates and chronology from the Karelian Isthmus, north-west Russia. *Geochronometria* 39(2): 101–121.
- Seitsonen O, Seitsonen S, Broderick LG et al. (2017) Burnt bones by Europe's largest lake: Zooarchaeology of the stone age and early metal period hunter-gatherers at Lake Ladoga, NW Russia. *Journal of Archaeological Science: Reports* 11: 131–146.
- Seppä H, Alenius T, Bradshaw R et al. (2009a) Invasion of Norway spruce (*Picea abies*) and the rise of the boreal ecosystem in Fennoscandia. *Journal of Ecology* 97: 629–640.
- Seppä H, Bjune AE, Telford RJ et al. (2009b) Last nine-thousand years of temperature variability in Northern Europe. *Climate* of the Past 5: 523–535.
- Sevast'yanov DV, Subetto DA, Sikatskaya ED et al. (2001) Osobennosti evolyutsii ozerno-rechnoy seti v basseyne Ladozhskogo ozera v golotsene. *Vestnik SPbGU* 1(7): 88–100.
- Siver PA and Kling H (1997) Morphological observations of *Aulacoseira* using scanning electron microscopy. *Canadian Journal of Botany* 75: 1807–1835.
- Smith BD (2011) General patterns of niche construction and the management of 'wild' plant and animal resources by smallscale pre-industrial societies. *Philosophical Transactions of the Royal Society B* 366(1566): 836–848.
- Snitker G (2018) Identifying natural and anthropogenic drivers of prehistoric fire regimes through simulated charcoal records. *Journal of Archaeological Science* 95: 1–15.
- Stockmarr J (1971) Tablets with spores used in absolute pollen analysis. *Pollen Spores* 13: 615–621.
- Subetto DA, Sevast'yanov DV, Savel'yeva LA et al. (2002a) Donnye otlozheniya ozer Leningradskoy Oblasti kak letopis' Baltiyskikh transgressiy i regressiy. *Vestnik SPbGU* 4(31): 75–85.
- Subetto DA, Wohlfarth B, Davydova NN et al. (2002b) Climate and environment on the Karelian Isthmus, northwestern Russia, 13000–9000 cal. yrs BP. *Boreas* 31(1): 1–19.
- Sugita S (1994) Pollen representation of vegetation in quaternary sediments: Theory and method in patchy vegetation. *Journal* of Ecology 82(4): 881–897.
- Taavitsainen J-P, Ikonen L and Saksa A (1994) On early agriculture in the archipelago of Lake Ladoga. *Fennoscandia* archaeologica XI: 29–39.
- Taavitsainen J-P, Simola H and Grönlund E (1998) Cultivation history beyond the periphery: Early agriculture in the North European Boreal Forest. *Journal of World Prehistory* 12(2): 199–253.

- Tarasov A, Nordqvist K, Mökkönen T et al. (2017) Radiocarbon chronology of the Neolithic–Eneolithic period in Karelian Republic (Russia). *Documenta Praehistorica* 44: 98–121.
- Thomas J (2016) What do we mean by 'Neolithic societies? In: Fowler C, Harding J and Hoffman D (eds) *The Oxford Handbook of Neolithic Europe*. Oxford: Oxford University Press, pp. 1073–1092.
- Timofeyev VI, Gerasimov DV, Lisitsyn SN et al. (2003) Issledovaniya stoyanok kamennogo veka na ozere Bol'shoye Zavetnoye. Arkheologicheskiye otkrytiya 2002 goda. Moscow: Nauka, pp. 64–66.
- Tolonen M (1980) Postglacial pollen stratigraphy of lake Lamminjarvi, S Finland. *Annales Botanici Fennici* 17: 15–25.
- Uino P (1997) Ancient Karelia: Archaeological studies: Muinais-Karjala: arkeologisia tutkimuksia. (Suomen Muinaismuistoyhdistyksen Aikakauskirja 104). Helsinki: Suomen Muinaismuistoyhdistys.

- Vanhanen S and Pesonen P (2015) Wild plant gathering in stone age Finland. *Quaternary International* 404(Part A): 43–55.
- Vuorela I (1999) The beginnings of agricultural land use in Finland: An assessment based on palynological data. In: Miller U, Hackens T, Lang V et al. (eds) *Environmental and Cultural History of the Eastern Baltic region. PACT 57.* Conseil de L'Europe, Rixensart, pp. 339–351.
- Vuorela I and Lempiainen T (1988) Archaeobotany of the site of the oldest cereal grain find in Finland. *Annales Botanici Fennici* 25: 33–45.
- Vuorela I, Lempiainen T and Saarnisto M (2001). Land use pollen record from the Island of Valamo, Russian Karelia. Annales Botanici Fennici 38: 139–165.
- Yushkova MA (2011) Epokha bronzy i ranniy zhelezniy vek ne Severo-Zapade Rossii. Academic dissertation. St. Petersburg: Institute for the History of Material Culture RAS, p. 377.